SHELTER COVE (ØQ5) 1 W UTC-8(-7DT) N40°01.69′ W124°04.46′

73 NOTAM FILE OAK

RWY 12-30: H3407X60 (ASPH) S-20 0.5% up NW

RWY 12: Thid dspicd 106'. Tree. Rgt tfc.

RWY 30: Thid dspicd 501'. Tree.

AIRPORT REMARKS: Unattended. Day use only; CLOSED ngts. Be alert for ultralights, hang gliders and parachuters invof arpt. Arpt use restricted by arpt manager to acft having a maximum certificated gross tkf weight of 12,500 ' or less, ctc arpt manager for additional info (707) 986-7447. Expect crosswinds, downdrafts, and extended periods of fog year-round. Student pilot solo flts prohibited. No practice apchs or

touch and go ldgs. Golf carts operating on and invof arpt. Terrain +40' drop off located 500' north Rwy 12 end.

AIRPORT MANAGER: (707) 986-7447

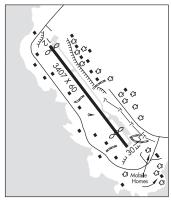
COMMUNICATIONS: CTAF 122.9

CLEARANCE DELIVERY PHONE: For CD ctc Oakland ARTCC at 510-745-3380.

RADIO AIDS TO NAVIGATION: NOTAM FILE UKI.

MENDOCINO (VH) (H) VORTACW 112.3 ENI Chan 70 N39°03.19'

W123º16.46' 312° 69.2 NM to fld. 2985/16E.



SAN FRANCISCO

KLAMATH FALLS

I\_2H

SHOSHONE (L61) 1 S UTC-8(-7DT) N35°58.12′ W116°16.16′

1568 TPA-2368(800) NOTAM FILE RAL

RWY 15-33: H2380X30 (ASPH)

RWY 15: Trees

RWY 33: Berm. Rgt tfc.

LGT PCL is out of svc. Ctc Bishop Arpt 760-872-2971 drg 1600-0000Z‡ M—F to sked an evening lgtg turn-on at Shoshone prior to ngt use. Rwy 15-33 edge lgts are mounted on short 3-4 inch stout non-frangible posts.

AIRPORT REMARKS: Unattended. Rwy CLOSED to helicopters.

AIRPORT MANAGER: 760-872-2971 COMMUNICATIONS: CTAF 122.9

CLEARANCE DELIVERY PHONE: For CD ctc Los Angeles ARTCC at 661-575-2079.

SIERRA SKY PARK (See FRESNO on page 162)

SIERRAVILLE DEARWATER (079) 1 SE UTC-8(-7DT) N39°34.90′ W120°21.24′

4984 TPA-5784(800) NOTAM FILE RNO

RWY 03-21: H3260X50 (ASPH) S-12 1.0% up SW

RWY 21: Thid dsplcd 193'. Rgt tfc.

AIRPORT REMARKS: Unattended. Ultralight activity on and invof arpt.

AIRPORT MANAGER: (530) 289-3201

**COMMUNICATIONS: CTAF** 122.9

CLEARANCE DELIVERY PHONE: For CD ctc Oakland ARTCC at 510-745-3380. RADIO AIDS TO NAVIGATION: NOTAM FILE TVL.

PALISADES (VL) (DH) VORW/DME 113.2 SWR Chan 79 N39°10.82′

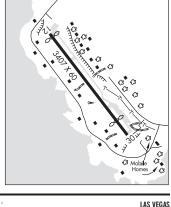
335° 24.4 NM to fld. 8850/16E. W120º16 18'

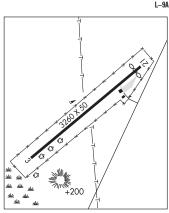
VOR unusable:

036°-048° byd 40 NM

112°-124° byd 40 NM blo 14,000′

112°-124° byd 53 NM





SISKIYOU CO (See MONTAGUE on page 210)